



Photo 1 - Robinson Rd EXISTING CONDITION



February 8, 2023 2:20 PM Canon EOS 6D Mark II

Photo Location: Distance to Turbine: 41° 56′ 03.32″ N, 74° 56′ 15.71″ W 3.97 miles





Photo 1 - Robinson Rd SIMULATED CONDITION



February 8, 2023 2:20 PM Canon EOS 6D Mark II

Photo Location: Distance to Turbine: 41° 56′ 03.32″ N, 74° 56′ 15.71″ W 3.97 miles









February 8, 2023 2:45 PM Canon EOS 6D Mark II

Photo Location: Distance to Turbine: 42° 55′ 31.33″ N, 74° 56′ 02.36″ W 3.46 miles









February 8, 2023 2:45 PM Canon EOS 6D Mark II

Photo Location: Distance to Turbine: 42° 55′ 31.33″ N, 74° 56′ 02.36″ W 3.46 miles





Photo 3 - Parmwood Rd. EXISTING CONDITION



February 8, 2023 4:50 PM Canon EOS 6D Mark II

Photo Location:

Distance to Turbine:

42° 53′ 37.729″ N, 74° 54′ 29.28″ W 1.62 miles





Photo 3 - Parmwood Rd. SIMULATED CONDITION



February 8, 2023 4:50 PM Canon EOS 6D Mark II

Distance to Turbine:

Photo Location:

42° 53′ 37.729″ N, 74° 54′ 29.28″ W 1.62 miles









February 8, 2023 12:00 PM Focal Length: Canon EOS 6D Mark II

Photo Location: Distance to Turbine: 42° 55′ 26.71″ N, 74° 56′ 04.76″ W 3.96 miles









: February 8, 2023 :: 12:00 PM I Length: 50 mm

Canon EOS 6D Mark II


Photo Location:
Distance to Turbine:

42° 55′ 26.71″ N, 74° 56′ 04.76″ W 3.96 miles



PHOTO SIMULATIONS

Sickler Road Wind Energy Project







:: February 8, 20 e: 3:30 PM Il Length: 50 mm

Canon EOS 6D Mark II

Photo Location:

Distance to Turbine:

42° 50′ 12.99″ N, 74° 51′ 40.67″ W 4.30 miles



Figure 6A PHOTO SIMULATIONS

Sickler Road Wind Energy Project




Photo 5 - US Hwy. 20 SIMULATED CONDITION



:: February 8, 2023 2: 3:30 PM Il Length: 50 mm era: Canon EOS 6D Mark II

Distance to Turbine:

42° 50′ 12.99″ N, 74° 51′ 40.67″ W 4.30 miles



Figure 6B PHOTO SIMULATIONS

Sickler Road Wind Energy Project



Photo 6 - Chyle Rd.

EXISTING CONDITION



Date: February 15, 2023
Time: 1:20 PM
Focal Length: 50 mm
Camera: Canon EOS 6D Mark II

Distance

Photo Location:
Distance to Turbine:

42° 52′ 48.25″ N, 74° 53′ 11.21 W 1.34 miles



Sickler Road Wind Energy Project
Town of Stark, Herkimer County, NY



Photo 6 - Chyle Rd.
SIMULATED CONDITION



February 15, 2023 1:20 PM Time: Focal Length: Camera:

Canon EOS 6D Mark II

Photo Location: Distance to Turbine: 42° 52′ 48.25″ N, 74° 53′ 11.21 W 1.34 miles







Photo 7 - Chyle Rd. **EXISTING CONDITION** 



February 15, 2023 1:15 PM

Canon EOS 6D Mark II

Photo Location: Distance to Turbine: 42° 53′ 10.25″ N, 74° 52′ 15.20″ W 0.88 mile





Photo 7 - Chyle Rd.
SIMULATED CONDITION



te: February 15, 2023 ne: 1:15 PM

focal Length: 50 mm
Camera: Canon EOS 6D Mark II

Photo Location:
Distance to Turbine:

42° 53′ 10.25″ N, 74° 52′ 15.20″ W 0.88 miles





Photo 8 - State Rte. 80 **EXISTING CONDITION** 



Photograph Information

e: February 15, 2023 e: 12:45 PM al Length: 50 mm

50 mm Canon EOS 6D Mark II Photo Location:
Distance to Turbine:

42° 53′ 49.28″ N, 74° 49′ 32.40″ W 2.23 miles



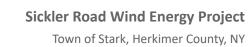




Photo 8 - State Rte. 80 SIMULATED CONDITION



## Photograph Information

e: February 15, 2023 e: 12:45 PM al Length: 50 mm hera: Canon EOS 6D Mark II

Photo Location:

Distance to Turbine:

42° 53′ 49.28″ N, 74° 49′ 32.40″ W 2.23 miles



Figure 9B PHOTO SIMULATIONS

Sickler Road Wind Energy Project
Town of Stark, Herkimer County, NY







:: February 15, 2023 :: 1:00 PM

ngth: 50 mm Canon EOS 6D Mark II Photo Location:
Distance to Turbine:

42° 53′ 54.76″ N, 74° 51′ 39.12″ W 0.45 miles









February 15, 2023 1:00 PM

Canon EOS 6D Mark II

Photo Location: Distance to Turbine: 42° 53′ 54.76″ N, 74° 51′ 39.12″ W 0.45 miles

Figure 10B PHOTO SIMULATIONS









February 15, 2023 1:00 PM Canon EOS 6D Mark II

Photo Location: Distance to Turbine: 42° 54′ 28.79″ N, 74° 51′ 35.90″ W 0.78 miles











February 15, 2023 1:00 PM Canon EOS 6D Mark II

Distance to Turbine:

Photo Location:

42° 54′ 28.79″ N, 74° 51′ 35.90″ W 0.78 miles

Figure 11B PHOTO SIMULATIONS





Photo 11 - Jordanville Rd. **EXISTING CONDITION** 



February 15, 2023 12:55 PM Canon EOS 6D Mark II

Distance to Turbine:

42° 54′ 36.60″ N, 74° 52′ 12.62″ W 0.75 miles





Photo 11 - Jordanville Rd. SIMULATED CONDITION



February 15, 2023 12:55 PM

Canon EOS 6D Mark II

Distance to Turbine:

42° 54′ 36.60″ N, 74° 52′ 12.62″ W 0.75 miles

